

### **National Trust**



Own / lease 250,000 ha – Largest land owner in the area we operate.

~5,000 Km PROW

~15,000 Km Permissive Paths

Don't have a paths inventory

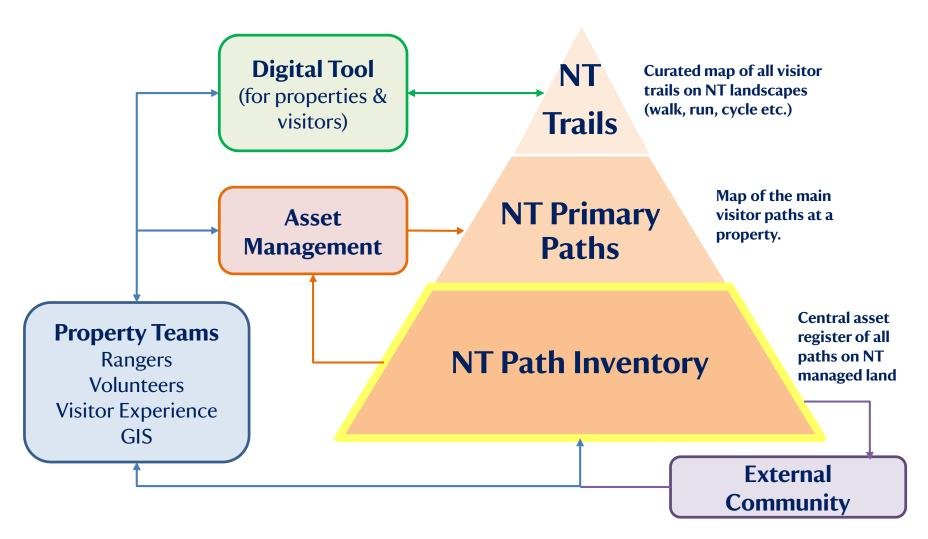
Access based organisation

Drive for more Open Data



# **Path Inventory**





# **Open Paths**



### 'Open Paths'

Geospatial Commission Crowdsourcing Competition Create, maintain and publish paths as Open Data. Crowd source data to provide UK-wide path dataset. Large land owners / Interest Groups / Downstream Market

#### **Crowd**

How to effectively Utilise a Crowd. UoS

#### **NT Paths**

### **Rule-Based App**

Online / offline 1Spatial

### **Consistency**

Establish standard tagging scheme for recording paths.

### **Open Data**

Master data in OpenStreetMap.

## **Proposal**



# Capture all paths on National Trust owned / leased land into OpenStreetMap

- Amend existing routes.
- Digitise new routes.

### Tag consistently

- Access entitlement
- Statutory, Permissive, Customer

#### **Monitor**

- Proactively monitor change

### **Schema**



highway
footway/ bridleway/ cycleway/ track/ path/ service/ steps/ no

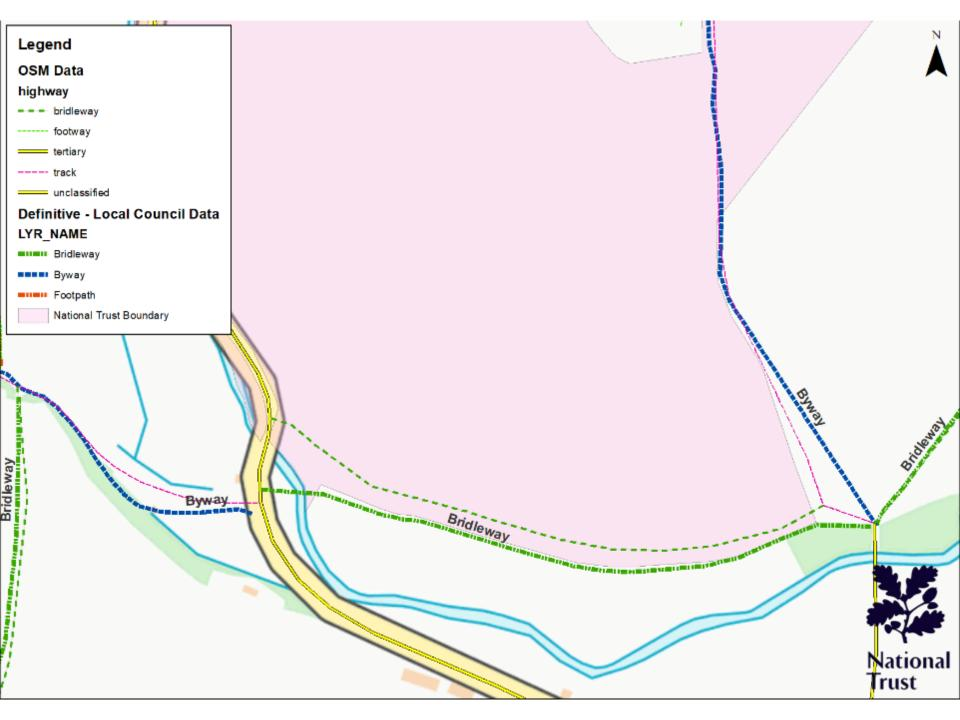
Physical

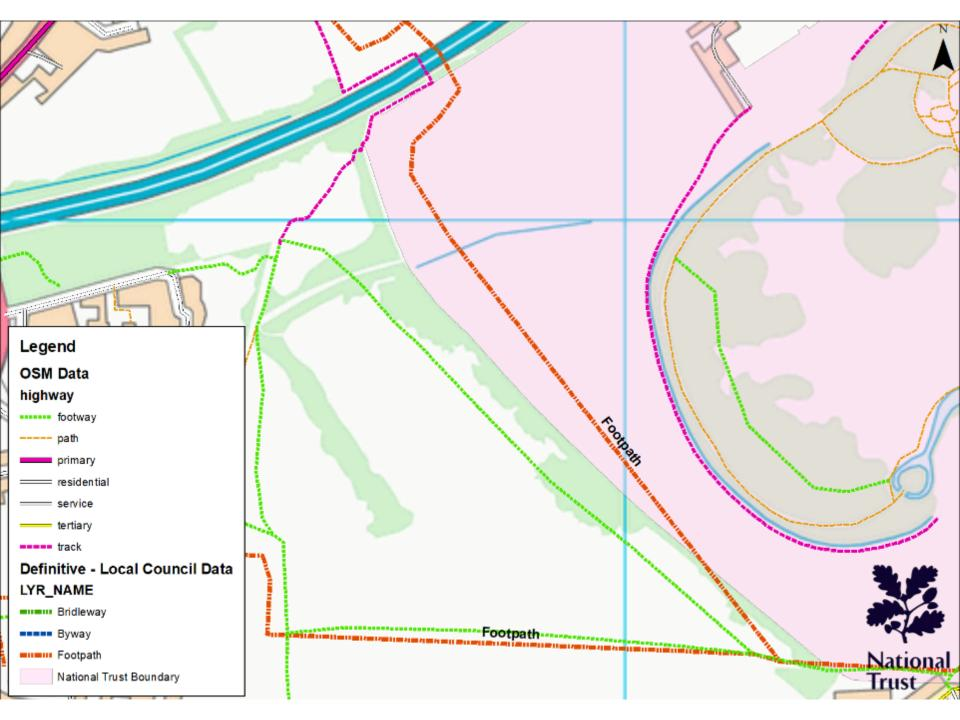
Access								
		designation	foot	horse	bicycle	vehicle	motor_vehicle	
Public Right of Way	Footpath	public_footpath	designated	permissive/private /no	permissive/private /no	private/no	private/no	
	Bridleway	public_bridleway	designated	designated	yes	private/no	private/no	
	Restricted Byway	restricted_byway	designated	designated	designated	yes	private/no	
	Byway	byway_open_to_all_traffic	designated	designated	designated	yes	yes	
		•	•					
Permissive Access	Permissive Footpath	permissive_footpath, -	permissive	private/no	private/no	private/no	private/no	
	Permissive Bridleway	permissive_bridleway, -	permissive	permissive	permissive	private/no	private/no	
	Permissive Cycle Path	permissive_cycleway, -	permissive/no	private/no	permissive	private/no	private/no	
Pay for entry routes		-	customers/no	customers/no	customers/no	private/no	private/no	
Access rights unknown		-	unknown/-	unknown/-	unknown/-	unknown/-	unknown/-	

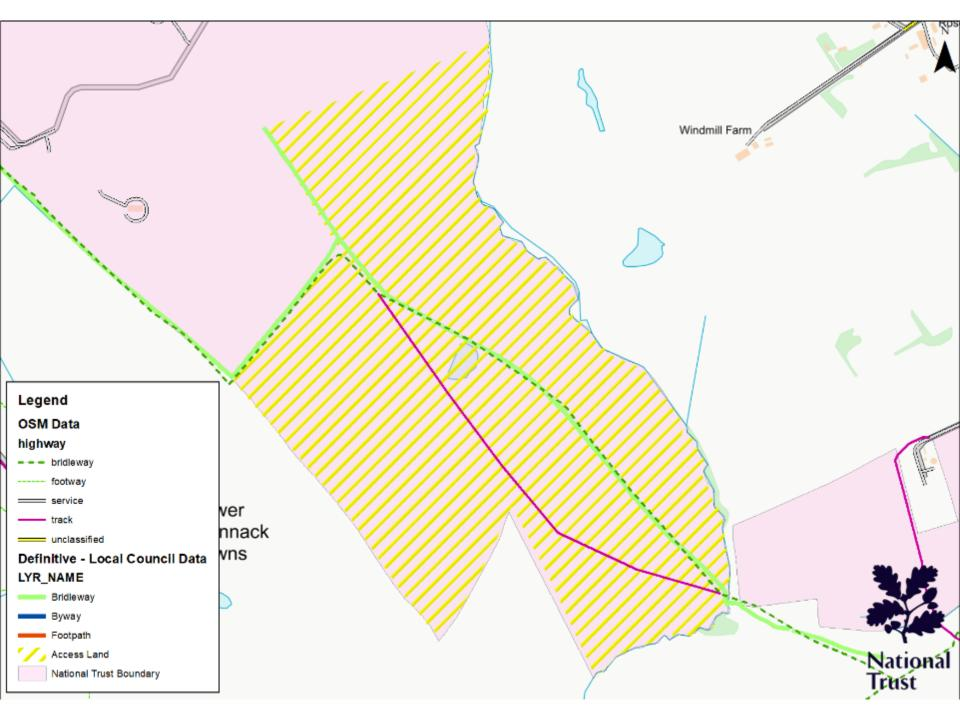
#### **Optional descriptive tags:**

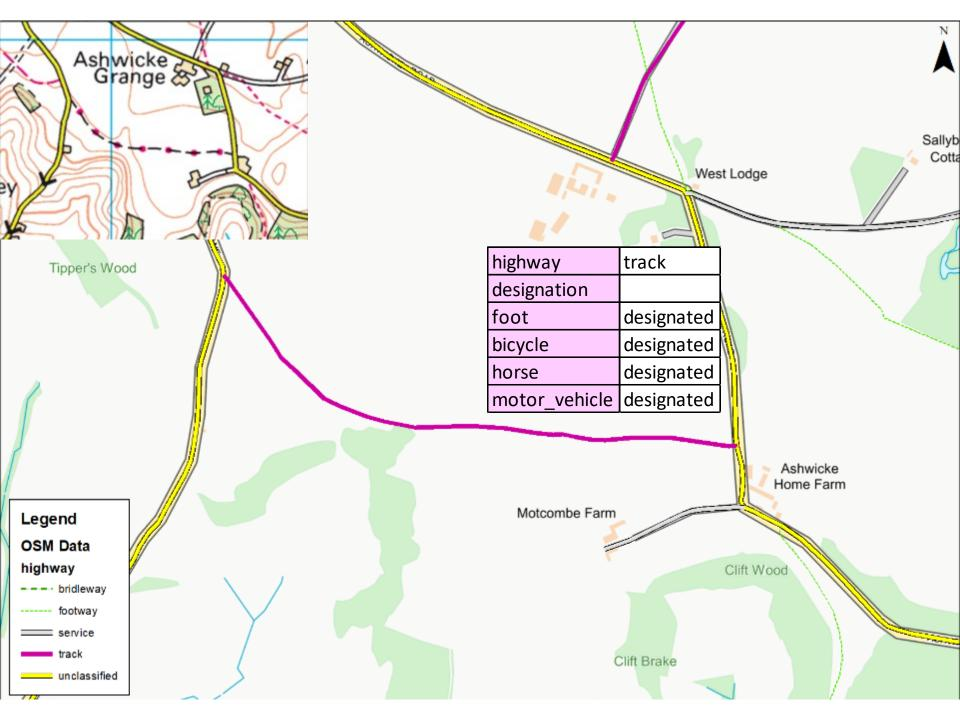
- prow\_ref, surface, tracktype, name, wheelchair, bridge, ford etc.

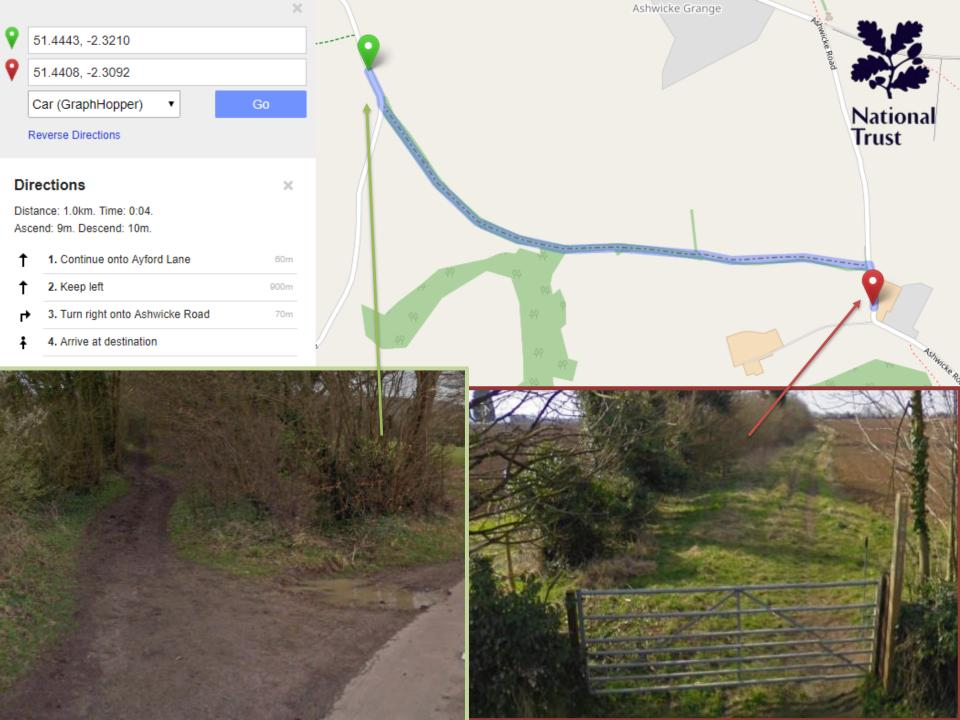












### **Project Timeline**



**Summer 2019** 

- 16 'Pioneer Properties' Variety.
  - Trial methods, assess volume.
- Property Team/Volunteer editor trial.

Autumn/Winter 2019

- Lessons learnt.
  - Refine processes, develop guidance.
- Recruit editors.

Spring/Summer 2020

- Launch wide-scale path data capture.
  - Property Teams.
  - Volunteers (NT, OSM).

# **Implications and Challenges**



**Crowd Editing** 

**Splitting Objects** 

Licensing

**Consistency & Monitoring** 

